Climatic and Environmental Reconstruction Based on Stable Isotopes of Parishan Lake (Iran)

D. Noorollahi^{A*}, H. Lashkari^B, M.Amirzade^C, Gh. Azizi^D, S.Sharafi^E

Manuscript Received: 23/10/2010 Manuscript Accepted: 19/02/2011

Abstract. The isotopic documents of lake deposition are suitable potential means for studying the intercontinental, environmental and climatic conditions. In order to study the environmental and climatic conditions of Parishan area in Fars province in Holocene, a Core was taken with the length of 2m from the Parishan lake sediment. From this core, kernel time series was provided from documents of carbon and oxygen isotopes. Results show that during the study period, climatic changes because gradual increasing in the value of ∂O^{18}_{carb} . This represents a weak dryness process in the area up to now. Contrary to this, carbon isotope documents during the study period show the more vigorous changes. Variability of ∂C^{13}_{carb} values during the study period is known as the result of changes in the value of evacuation of underground waters to the lake. As it is observed in the process at ∂O^{18}_{carb} throughout the study period, ∂C^{13}_{carb} values have an increasing process, yet the observed changes in ∂C^{13}_{carb} value are more vigorous than ∂O^{18}_{carb} and it seems that variation of underground waters was not in complete harmony with dryness process of the area. It seems that achievement of underground waters around the lake in the form of well and aqueduct is the intensify factor for the reduction of underground inputs to the lake.

Keywords: Climate and Environmental reconstruction, Stable isotopes, Parishan Lake

^A·Corresponding author Eslamic Azad University, Branch of Khorramabad, Khorramabad, Iran. Email:d.noorollahi@yahoo.com

B, C Associate Prof., Shahid Beheshti University, faculty of earth science. Tehran, Iran,

^D Associate Prof., university of Tehran, faculty of Geography, Tehran, Iran,

^EM.A. in Geomorphology, university of Tehran

Introduction

There is not comprehensive information environmental and climatic conditions of Iran during the Holocene period. In addition to this, locating situation of Iran in near east as a transition area between Europe, Asia and Africa has a high importance for identifying climatic systems of area. Near east because of its Importance as the first home land of agricultural progress and bridling animals was always interesting for researchers. (Bentliff and van zeist, 1983). Yet, in contrast with other areas, this area was less researched. (Farrand, 1979).

Although in the other countries such as turkey, Syria and Saudi Arabia, many studies have been done, the information in case of Iran is limited. Most of these researches are related to west and northwest of Iran in direction of Zagors Mountains These studies include Biology (Bottema, Pollination Djamali et al., 2008), sedimentology of Urmia lake (Kelts and Shahrabi, 1986), Pollen record of Alamo lake (Diamali, 2009; Ann, 1987), sediment Geo-chemistry (Hutchinson and Cowgill, 1963), Pollination Biology (Van zeist Boltema, 1963; Van Zeist and Bottema 1967;El-Moslimany,1986;1987),plant microfossils (Wasylikowa, 1967; Bintliff, and Van Zeist, 1983), cladoceran assemblages (Megard 1967), Diatoms (Snyder et al., 2001) and stable isotopes of Zeribar lake (Stevens et al., 2001), ecology of ostracoda (Griffiths et al., 2001) and multievidence studies of Mirabad lake (Stevens et al., 2006). In addition to this, there are sparse documents in the other areas that consist of pollen data of maharlou lake (Djamali et al., 2009), Pollen record in forest areas of north Hyrkanian (Ramezani et al., 2008), stable isotopic Mollusks of Caspian sea (Lahijani et al., 2007) and paleosols of North (Wich and Michael, 2003, 2005; Kehl et al., Considering the low homogeny of Iran and its environmental and climatic differences, use of modern methods and providing more evidence in different areas, especially in the areas that have been studied are essential. Many researches on the lake isotopic evidence showed that this evidence represents useful information about environmental and climatic conditions in the past. Indeed, the isotopic evidence of lake sediments is efficient potential means for the study of climatic intra-continental environmental conditions (Wang et al., 2002). Efficiency of this method for the lake carbonate uses this method as a means for studying the deep-seated of climate and environment (Andrews, 1997; leng et al., 2004). For example, isotopic studies of lake sediment at the center of turkey have provided good documents for climatic and environmental conditions (Roobert et al., 2001). This method was used for the survey of hydrological changes of a lake in (Hamarlund, Sudan 2003). has provided plateau some useful information from the isotopic and documents of Van Lake Past environmental conditions (wick et al., 2003). Along these studies, in this research for providing Isotopic evidence of Parishan lake sediment, our aim is to provide some climatic information from and environmental conditions of area environmental evidence from southern part of the country.

Study Area

Parishan Lake is located in about 15 kilometer of south east of Kazeron County in Fars province (Fig. 1). This lake has been formed at a low deep depression (shahrabi, 1994; Hammarlund Thomsen, 2003). In terms of structural and geological studies, Parishan Lake is located at the palm of plaited Zagros (Aghanabati, 2004). With attention to widespread existence ofGachsaran formation at Parishan basin and also Kazeron fault: it seems that formation of lake is related to the movement of Kazeron fault and slide of some parts of the formation during Quaternary. In the north

and south of Parishan district, two mountain chains from west to east were lengthened parallel to each others that are continuity of the same two mountain chains where Kazeron plain is located among them. In the east of lake, there are lime cliff and massive destructive blocks affected by erosion. In the District of Parishan Lake, there are dense and deep rocked lapies. These lapies mainly were extended on the Asmari formation and rocked lapies are visible in the northern parts of west and east of the lake. In terms of hydrology, lake is blocked and lime and marl classes surrounded it, and bed lake formations are formed from chalk and marl classes of Fars group and only at the edge of northern angle, they are formed by Asmari formation. Gachsaran Formation is seen at east south of the lake and includes the layers of chalk, lime, salt and Dolomite with marls. The old alluvial of area consists of silt, clay, lime and new alluvial in the form of cone including pebble, lime gravel and clay in the form of talus that cover hill side and fans seen as the remarkable supplies of underground waters on it. Lake sediments show the limit of

water retreat (Fig. 2). In terms of climatic situations, Parishan area belongs to the warm zones of Fars. This area is known as Persian precipitation zone that surrounds medial parts of Persian Gulf to south of Kerman and Fars. 60 percents of precipitations in this area occur in winter, so it has the highest winter precipitation centralization in Iran (masoodian, 2003). Also, it seems that the main part of precipitation in this area results from Sudanese systems. In this area, the main part of precipitation moisture of area is from tropical seas such as Arab sea, Persian Gulf and Red sea. The space of lake changes during various years as in dry season, the water of lake evaporates and the lake becomes swamp. In recent years, because of reduction of annual rainfall, the lake level has been fallen and the lake has located at the ridge of Temperature of Parishan lake water is about 4 C° in winter and varying to 32 C° in summer. The General characteristics of basin and Parishan Lake are as follows (Table 1).

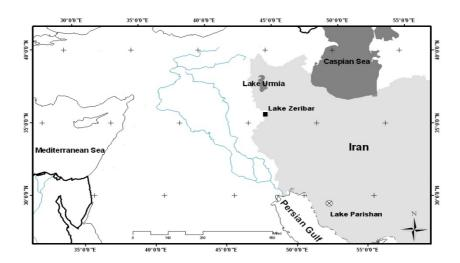


Fig. 1. Map of Parishan Lake Location in the Near East

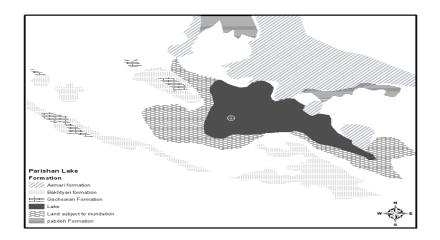


Fig. 2. Map of Main Formations Around the Lake

Table 1. General Characteristics of the Parishan Basin and Lake

Characteristic	Values	Unit
Latitude	29° 28′ n	•
Longitude	51° 53′ e	
Mean monthly evaporation	200.259	mm
Maximum monthly evaporation	398	mm
Precipitation	400	mm
Mean depth	165.4167	cm
Max depth	205	cm
Altitude	820	m
Basin area	257.57	km ²
Lake area	42.5	km ²
Basin primer	98	km
Lake primier	40.5	km
Mean p-e ratio	55	mm
Mean water temp	22.7	\mathbf{c}°
Oxygen	6.11	mg/l
P-e & lake level (r ²⁾	0.86	
Ph	8.19	

Methodology Elemental Analysis

Sampling operation was done by a corer piston, a model of living stone. Among sediments emerging during recent years near the center of lakes, some cores of water were taken with the length of 2 meter. Because of high adherence of the lake sediment, removing the sediment from lower layers was not possible. After sampling, removed cores were transferred to Geomorphology laboratory of Shahid Beheshti University. At first, in the lab, those cores were divided to 3 to 5 cm parts. Preparation of samples was done based on

S.O.P-core sampling (washing Draft subsample-washing- protocol. Doc). samples were poured in the case or plastic lacuna that was signed and soaked by condensate distilled water solution. Samples in this case should be soaked in this solution at least for 24 hour, but this operation should not last more than 48 hours. During this operation, at least one time, the solution should be striked and in order to prevent the pollutants existing in the air, it's better to cover lacunas. In next stage, all samples are washed in the 63 µm scalp and then, samples are ready for drying and wiping under the temperature of 60 °C for 24 hours. Wiped samples were poured into the special lacunas and precisely signed to be ready for stage of separating microfossils. In this study, detachment of microfossil operations was done manually. For every sample between 3 to 30 ostracoda, mature sample was separated. But in those samples that have too small number of ostracoda (slight), all of mature and young ostracodas were abrupted for analysis.

Isotopic Measurement of Carbonate Sediments

Bulk isotope compositions of carbon and oxygen were measured in University of Ottawa, Faculty of Science (Earth G.G. Sciences) Hatch Isotope Laboratories, 130 Louis Pasteur. Samples are weighed into exetainers, 0.1 mL of H3PO4 (S.P. 1.91) is added to the side and exetainers are capped and Helium-flushed horizontally. Reaction at 25.0C for 24hrs (calcite) or 50.0C for 48hrs (dolomite) is followed by extraction in a continuous flow. The measurements are performed on a Delta XP and a Gas Bench II, both from Thermo Finnigan (See Application Flash Report G 31 from Thermo Finnigan). Analytical precision (2sigma) is +/-0.1permil. The isotopic composition of samples is defined and reported in the conventional ∂-scale in parts per thousand:

$$\partial_{sample}$$
 (%) = [(R_{sample} - R_{standard}))/(R_{standard})]×1000

Where R is the abundance ratio of C¹³/C¹² or O¹⁸/O¹⁷ in the sediment samples or in the standard. Isotope ratios are reported related to the PeeDee Blemenite (PDB) standard for carbon and oxygen isotope measurements on bulk CO₂.

Results Chronology

Based on two age-evaluating samples in Parishan Lake at depths of 70 and 220 cm by Jones, the following model (Fig. 3), was provided for identifying chronological phenomenon. Based on this model, data of this study represent almost 1800 year history.

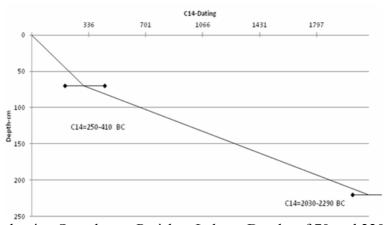


Fig. 3.Two Age-evaluating Samples on Parishan Lake at Depths of 70 and 220 cm by Jones

Isotope Composition of Carbonate Sediment

(∂C^{13} carb and ∂O^{18} carb)

The result of isotope analysis of Parishan Lake carbonates are mentioned below (Table II). The values of ∂O¹8 carb of carbonate at core of Parishan Lake are varying between 5.1 - 6.7 (n=31) (Fig. 3). Changes of these values were small and

less than 2. Average of these values is 5.92 that in contrast to isotopic evidence of Zeribar and Mirabad lakes, is higher. Standard deviation of these values is 0/63 that represents data transmittal around average and even the data. ∂O^{18}_{carb} values from past to now without remarkable changes covered a monotone process so, determining the different zones in these

values is difficult. ∂C^{13}_{carb} values rather than ∂O^{18} carb show more variations (Fig. 3). Average of these values is -4 that with attention to the blocking of lake are not unexpected. Minimum of these values is -6.61, maximum is 1.30 (n=31), variation extend of carbon value reached nearly to 7 and standard deviation of these data is 2.35. Overall, these values show more variations during the study process as among these values, 3 zones remarkable and it's possible to interpret environmental conditions into these zones, separately. The lowest values are located in number one zone. This zone is set among 125 to 195 cm in this zone, values are near to -6 and an increasing process is visible in this zone and shows less values of variation extend. Special characteristic of this zone is to have the least values and the observed lowest values of ∂C^{13}_{carb} at the core are in this zone. Zone 2 is located among 55 to 125cm, the variation extends of values is more, values are near to -4 and these values have higher quantity rather than zone 1. The increasing procedure

observed in the previous zone is more intensive in this zone. Peak of this zone is reached to -2 that almost are located at depth of 100 cm. This zone with enhancing the value of ∂C^{13}_{carb} is finished in values higher than zero. Zone 3 that is nearest zone is begun from 50cm. In terms of ∂C¹³ carb data, this zone is the most different zone. The highest quantities are belonging to this zone. ∂C^{13}_{carb} values in this zone are nearly upper zero. Transition of zone 2 to this zone with a swift and sudden shift of ∂C¹³ carb value is characterized by upper zero. After this shift, the values negotiated an almost steady process. Totally, in ∂C^{13}_{carb} , values have more changes rather than ∂o^{18}_{carb} and these values show a given increasing procedure up to now. This increasing procedure occurred weaker and less swing in ∂o^{18}_{carb} values and these values do not show any correlation with ∂C¹³carb values. Covariance between these values is -2.5. A linear relation is not observed between quantities of ∂o^{18}_{carb} and ∂C^{13} carb.

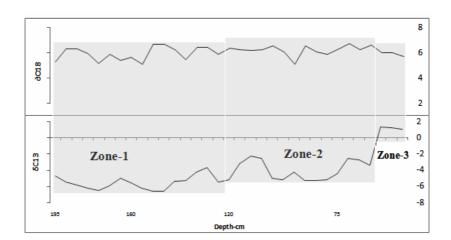


Fig. 4.Variation of ∂o^{18}_{carb} (up) and ∂C^{13}_{carb} (down) in Difference Depth Values of ∂c^{13}_{carb} Showed Three Remarkable Zones.

Table 2. Result of the Isotopes Analyzing of Parishan Lake Carbonates

Sample	Depth-	Delta 13C x	Delta
ID	cm	1000	18O x
			1000
		vpdb	vpdb
LK-	190-195	4.68	5.31
LK-	185-190	5.42	6.30
LK-	180-185	5.83	6.32
LK-	175-180	6.19	5.95
LK-	170-175	6.44	5.13
LK-	165-170	5.95	5.98
LK-	160-165	5.01	5.38
LK-	155-160	5.56	5.64
LK-	150-155	6.23	5.10
LK-	145-150	6.54	6.65
LK-	145-150	6.61	6.69
LK-	140-145	5.39	6.26
LK-	135-140	528	5.48
LK-	130-135	4.25	6.44
LK-	125-130	3.67	6.44
LK-	120-125	5.40	5.88
LK-	115-120	4.12	6.35
LK-	110-115	3.15	6.23
LK-	105-110	2.21	6.17
LK-	100-105	2.49	6.24
LK-	96-100	5.01	6.54
LK-	96-100	5.16	6.07
LK-	92-96	4.25	5.12
LK-	84-88	5.26	6.55
LK-	80-84	5.28	6.07
LK-	75-80	5.17	5.90
LK-	70-75	4.44	6.33
LK-	65-70	2.53	6.74
LK-	60-65	2.76	6.24
LK-	55-60	3.34	6.61
LK-	40-45	1.3	6.01
LK-	40-45	1.22	5.99
LK-	30-35	1.08	5.73

Discussion

Oxygen Isotopic Composition of Carbonate (∂o^{18}_{carb})

Many factors can be considered as the controller of isotopic values of Lake Carbonate. We cannot attribute ∂o^{18}_{carb} changes to only one factor. It's usually

interpreted in this way that in the lake environment, the oxygen isotope value changes are related to temperature variability and the ratio of precipitation/ evaporation (Leng and Marshall, 2004). Yet, attributing ∂o^{18}_{carb} changes to different factors in spatial conditions of studies is different. So, It should be considered that measured isotopic changes in sediment can related to the vast extend environmental process. So, in researches, surveying all of the possible affecting factors is essential. In lake environments, different factors determine swing oxygen isotope of lake sediment, yet the most important factors can be substance source, water temperature, period of settlement and quantities of output and input of the lake (Benson et al., 1996). Studies show that variation of ∂o^{18}_{carb} value of rain water at the middle and high latitude has a respective relation with the temperature (Rozanski and Conifiantini, 1992). Epstine studied tentative relation between temperature and ∂o^{18}_{carb} values of carbonate known as equation of paleo temperature by Greek (Hu et al., 2006; Epstine et al., 1953). In current conditions, in Europe, the isotopic composition of rain shows a near relation with the variations of air surface mean temperature. In lakes with closed systems, such temperature dependence can provide useful information for paleo temperature of area (Wang et al., 2002).

In open hydrological systems, the isotope compositions of lake water oxygen clearly reflect isotopic composition precipitation (rain and snow) value of the lake (leng and marshall, 2004). Overflow and time of water resident time are reduced or sometimes reached to zero. Then, at this time, isotopic composition of lake water is near to the input value of lake. (Wang et al., 2002). Yet, sometimes, we can't attribute variation of ∂o^{18}_{carb} values of lake water to the only one factor (Fan et al., 2007). The relation of calcite detachment with the 4.3 temperature changes only one

in thousand at ∂o^{18}_{carb} values of calcite. (kim and o, Neil, 1997). In some lake environments, $\partial o^{18}_{\text{carb}}$ values of lake water are not clearly related to mean annual precipitation. When period of lake water resident time is long, isotopic variation of lake water oxygen is controlled by basin and efficient hydrological process of lake. this case, evaporation has more important effect on the isotopic composition of lake water. Totally, evaporation can be most the important affecting factor on isotopic composition of stationary water extend and closed systems, especially in the arid area, evaporation causes lack of water. (Wang et al., 2002). Also, we should note that dynamic evaporation of lake waters is related to the value of relative humidity of air (mark Buhay et al., 2009). So, we can use ∂o^{18}_{carb} values of close system for rehabilitating hydrological conditions of lakes. Of course, this point is also important that existence of fundamental upheaval in hydrological systems of lake leads to the change of controlling factors of ∂o^{18}_{carb} values. In this situation, ∂o^{18}_{carb} value of sediments can be a function of input value of lake because in this case in contrast with input and output of Water Lake, evaporation becomes too little. Also, if water settlement time reaches to near of zero, the ∂o^{18}_{carb} values are reflecting evaporation value in the area (Wang et al., 2002). So, the existence of an arid period results to the reduction of input and increasing settlement time of lake. At this time, as a result of increasing surface evaporation, the ratio of evaporation /input (E/I) of lake water becomes richer than ∂o^{18}_{carb} . Parishan lake is located in southern semi arid area of Iran. Currently, correlation of water surface variation with the ratio of (P-E) is near to 0.86 (Fig. 4). This shows that now, the main value of lake input is provided from precipitation. So, it seems that some values of Water Lake result from underground waters but there is a little accurate information about it. Now, lake does not have main output in

the form of runoff and it seems that most of the water lack is caused by evaporation. Then, lake is settled in a dip that water of lake to overflow. So, lake is in almost condition and morphological closed situation. High mean value of oxygen isotope in this lake rather than lakes of west of the country (Zeribar and mirabad) represents the evaporation in controlling isotopic values of this lake, because most of time, small quantities of ∂o^{18}_{carb} represent open systems and high value represent closed systems. (Fan et al., 2007). So, it seems that the ratio of E/I is an important controller of Parishan lake $\partial o^{18}_{\text{carb}}$. Variation of Isotopic evidences is interpreted as a result of variation of seasonal precipitations. So, the low values of oxygen isotope of lake carbonates at early Holocene are because of enhancing winter precipitations and high values of oxygen isotope at middle Holocene is because of enhancing spring precipitation (stevens et al., 2006). Also, Variation of Isotopic evidences of Zeribar lake is because of seasonal precipitation changes. Lighter values of oxygen Isotope cause more negating Isotopic evidence of Zeribar lake (Stevens et al., 2001) while Jones knows evaporation as a main controller of Isotopic values of Zeribar lake. Also, controlling function of isotopic values of Zeribar Lake is variation of precipitation source area (Jones and Robert, 2007). Also, in the east south of turkey, changes of ∂o^{18}_{carb} values in a closed hydrological system are attributed to the changes of evaporation in the area (Eastwood et al., 2007). Isotopic variation of carbonates of a lake in the west of Poland is interpreted as result of climatic changes and hydrological variations oflake (Apolinarska, 2009). In a study in the east of Canada about Isotopic evidence of a lake, variation of E/I Ratio was used for reconstruction of past hydrological (Mark buhay changes 2009). Considering that precipitation is the most important source for water of Parishan lake, the Ratio of E/I can be

changed to E/p. so, the changes of ∂o^{18}_{carb} can represent a history of drought of the area. The value of ∂o^{18}_{carb} during the study period shows low oscillation conditions. Leveling of these values implies this fact that during the study period, any important changes did not occur in precipitation values, the value of ∂o^{18}_{carb} did not show a firm correlation with the value of ∂C^{13}_{carb} and this correlation became firm only at upper part of the core in zone 3.

It seems that only in this period, controlling factors affect the isotopic

values of carbon and oxygen equally and a gradual increasing procedure is visible in the ∂o^{18}_{carb} value of lake. This procedure shows the gradual drying of area. This procedure of gradual dryness is totally known throughout the zone of morocco to India at late Holocene (Schilman et al., Yet. evidences show 2001). enhancement of precipitation and transcending level of lake in southern zone such as Sudan (Hammarland et al., 2003).

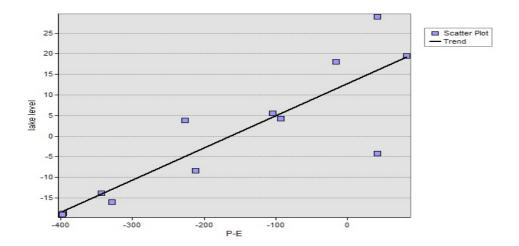


Fig. 5. Graph of Strong Correlation between P-E Ratio and Lake Level

Carbon Isotopic Composition of Carbonate (C^{I3}_{car})

In Lake environment, the effective function on ∂o^{13}_{DIC} are variable. The important factors of determining these changes are generally ∂o^{13}_{DIC} of input water of lakes and exchanging Co_2 , respiration and photosynthesis of aquatic plant of the lake (Hu *et al.*, 2006).

The inputs of soft water into the lake almost lead to lower pH of Water Lake that will result to decreasing Alkali nature of Water Lake. Lowing of Alkali nature totally leads to negating ∂C^{13} of Water Lake. In closed basins, high evaporation increases Alkali nature of water lake that is accompanied with enhancement of ∂o^{18} (Fan *et al.*, 2007). Underground waters and river flows have generally low values of ∂o^{13} , for example in north of Europe these

values at calcite are between -10 and -15, but higher values of ∂C^{13} (-3 to +3) are seen in underground waters of karstyic zones where carbon atoms are formed with breaking up lime stones (Andrews et al., 1997). In addition to this, aquatic plants of lake generally use carbonates during photosynthesis. When producting and growing of lake plants are high, ∂C^{13} value of lake is affected by this action, so that aquatic plants prefer taking C¹² during operation that increases value of ∂C^{13} in the lake (Hue et al., 2006). Planktons also use C¹² values that leads to enrichment of C^{13} over left in the water of lake and finally, enriches ∂C^{13} (Schwalb et al., 1999). Indeed, lake water's ∂C¹³DIC changes with biological production of lakes. During life of lakes when rich biomass conditions

and enhancement of production occur, C¹² of carbon supplies is decreased and value of C¹³ increases. In lake environment with closed hydrological systems, especially in Non karstyc basin, high values of ∂C^{13} show different degrees of balance of ∂C¹³DIC with Co₂ of atmosphere (Wang et al., 2002). Intensive evaporation of water of lakes will release $C^{12}o_2$ to the atmosphere and there upon ∂C¹³DIC of lake will become richer (Xu et al., 2006). Under conditions of atmosphere Co₂ balance with ∂C^{13} , lake water will generally experience some values between +1 to +3 (Wang et al., 2002). There are some big lakes with closed hydrological systems, especially in arid areas in which both ∂O^{18} and ∂C^{13} are high and positive. In these cases, values show near correlation. This correlation almost useful for measuring is hydrological closing of the lake. In closed lakes, values of ∂O18 and ∂C13 because of evaporation and atmospheric exchanges Show high covariance. (Tanner, 2009). Indeed, high correlation between ∂C^{13} and ∂O¹⁸ can represent a common practical mechanism on the lake water and dissolved inorganic carbon (Eastwood et al., 2006). During the study period, value of ∂C¹³ carb of Parishan Lake shows more variations rather than The ∂O¹⁸ carbobserved increasing procedure in the value of oxygen Isotope is more intensive and full of variations. Changes of ∂C^{13}_{carb} values from - 6 to near of- 2 portend that intensive variations occur in the controller source of these values. These changes represent that possibly during the study, this lake was affected by different controller factors. So, three separate zones are determined for surveying these factors in different terms.

Zone 1 (120 to 195 cm) (1800-900 ¹⁴ c years BP)

This zone includes lowest part of the core and is almost longest zone of this core. Data of ∂C^{13}_{carb} are at the lowest values of this zone. Also, the least observed ∂C^{13}_{carb} at the whole of study term is in this zone

and the average of the carbon Isotope is – 5.41. $\partial C^{13}_{\text{carb}}$ value of the lake in this zone probably is not in balance with Co2. Low correlation of ∂C^{13}_{carb} and ∂o^{18}_{carb} values show that the lake experiences more open conditions. In these cases, especially in karstyc areas, these low values could be because of more recharge of underground waters to the lake. With respect to karstyc stones of area, more recharge underground waters can result in lowering of $\partial C^{13}_{\text{carb}}$ values. Existence of Gypsum shows more intensive crystals underground flows to the lake. So, more underground recharge possibly is the main factor of lowering $\partial C^{13}_{\text{carb}}$ values.

Zone 2 (55 to 125 cm) (900-175¹⁴ C years BP)

 ∂C^{13}_{carb} values of carbon at this term have higher values. Average of values in this term is -3.93. After this zone, the increasing process of ∂C^{13}_{carb} values becomes more intensive. Increscent process of ∂C^{13}_{carb} values during this period is interpreted as a result of gradual decreasment of underground recharge. Decreasing underground water recharge in the area could follow gradual procedure of area dryness. These changes of underground water are more intensive than climatic phenomenon. So, it seems that a kind of intensifier factor is effective on depletion and falling of underground waters. The archaeological evidences of Lake Border and existence of old aqueduct in the area show long record of exploiting underground waters in the area. It seems that increasing procedure of ∂C^{13}_{carb} values of Parishan Lake in this zone was coincided with start of exploitation of underground waters and agricultural consumption.

Zone 3 (40 cm to surface sediment) (about 150 recent years)

This zone is determined with a sudden shift of ∂C^{13}_{carb} values up to zero. Most of correlations between values of ∂C^{13}_{carb} and ∂o^{18}_{carb} were seen in this zone showing

complete closing of the lake. Most probably, swift incensement of values of $\partial C^{13}_{\text{carb}}$ in this zone is because of high reduction in recharge of underground waters. This causes those values of $\partial C^{13}_{\text{carb}}$ set in more balance with Co_2 of atmosphere. High reduction of underground water recharge is most possibly because of pickup underground waters by well and aqueduct. Actually, these changes do not show any harmony with gradual procedure of drought in the area.

Conclusion

Gradual enhancement of ∂O^{18} carb values during the study term of Parishan Lake represents a week drought procedure in the area. In the final part of the study term, that is zone 3, changes in the values of ∂O^{18}_{carb} of the carbon Isotope show human's effect rather than environmental factors. Throughout the study term, high variations are not seen in the values of input and output of the lak. Values of ∂C¹³carb show more intensive changes during the study term. Assessment of the carbon Isotope's results shows that main changes in the values of ∂C^{13}_{carb} of Parishan Lake occur as a result of changes in the underground water's recharge. Variation of underground water's recharge in the area shows unusual harmony with the drought procedure of the area, because underground water usually shows less sensitivity to the climatic changes rather than surface waters. With respect to the severity of underground water's reduction in the area, it seems that the role of human factors is more important for these changes. Archeological evidences at the margin of the lake portended that habitancy and use of underground aquifers in the form of aqueduct around the lake have a long background. So, intensifier factor of underground water changes is anthropogenic factor. Sudden and intense shift of the values of ∂C^{13} carb in zone 3 represents hard reduction of underground recharge. It seems that this term is accompanied by adding system of well and more picking of underground waters. After this term, with respect to high correlation of values of ∂C^{13}_{carb} and ∂o^{18}_{carb} , lake has experienced complete close conditions and main input values of lake are resulted from precipitation and evaporation. In this term, hard evaporation of surface water of the lake is the controller of both values of ∂c^{18}_{carb} and ∂C^{13}_{carb} causing that values of ∂C^{13}_{carb} set in exchange with the CO₂ of the atmosphere.

Refrences

Aghanabati, A. 2004. Geology of Iran. Geology organization of Iran publication. (In Persian)

Andrews, J.E, Riding, R., Dennis, P.E. 1997. The stable isotope record of environmental and climatic signals in modern terrestrial microbial carbonates from Europe. Palaeogeography, Palaeoclimatology, Palaeoecology, **129**: 171-189.

Ann P. El-Moslimany, 1987. The late Pleistocene climates of the Lake Zeribar region (Kurdistan, western Iran) deduced from the ecology and pollen production of nonarboreal vegetation, *J. of plant Ecology*, **72:**131-139.

Aplinarska Karina and Dan Hammarlund. 2009. Multi-component stable isotope records from Late Weichselian and early Holocene lakesediments at Imiol--ki, Poland: palaeoclimatic and methodological implications. *J. of quaternary science* DOI: 10.1002/jqs. 1274.

Benson L.V. Benson, J.W. Burdett, M. Kashgarian, S.P. Lund, F. M. Philips, R.O. Rye.1996. Climatic and hydrological oscillationsinoscillations in the Ownes Lake Basin, and adjacent Sierra Nevada, California, Science, **274**: 746-749.

Bintliff, J.L. and van Van Zeist, W. 1983. Palaeoclimates, palaeoenvironment-and

- hunman comnniunities in the eastern Mediterranean region laterregion later prehistory. BAR International Series 133, Oxford: British ArchaeolovicalArchaeological Reports.
- Bottema, S. 1986: A late Quaternary pollen diagram from Lake Urmia (northwestern Iran). Review of Palaeobotany and Palynology, **47:** 241-61.
- Dajamali Morteza, de Bealieu Jacques-Louis, Andrieu-Ponel Valerie, Berberian Manuel, F.miller Naomi, Gandouin Emmanuel, Lahijani Hamid, Shahhosseini Majid, Ponel Philippe, Salimian Mojtaba, Guiter Frederic. 2009. *J. of Archaeological Science xxx*, **23:** 1-12. (In Persian)
- Djamali, Morteza. Jacques-Louis de Beaulieu, Madjid Shah-hosseini, Valérie Andrieu-Ponel, Philippe Ponel, Abdolhossein Amini, Hossein Akhani, Suzanne A.G. Leroy, Lora Stevens, Hamid Lahijani, Simon Brewer, 2008. A late Pleistocene long pollen record from Lake Urmia, NW Iran, Quaternary Research, 69: 413–420. (In Persian)
- Djamali, Morteza. Jacques-Louis, De Beaulieu. Naomi F, Miller. Vale'rie, Andrieu-Ponel. Philippe, Ponel. Razieh, Lak. Nasser, Sadeddin. Hossein, Akhani. Hassan, Fazeli, 2009. Vegetation history of the SE section of the Zagros Mountains during the last five millennia; a pollen record from the Maharlou Lake, Fars Province, Iran. Veget Hist Archaeobot, **18:**123–136. (In Persian)
- Easwood J. Warren, Melanie J. Leng, Neil Roberts and Basil Davis. 2007 Holocene climate change in the eastern Mediterranean region: a comparison of stableisotopestable isotope and pollen data from Lake Go" lhisar, southwest Turkey. *J. of quaternary science*, **22**: 327–341.
- El-Moslimany, A.P. 1986: Ecology and late Quaternary history of the Kurdo-Zagrosian oak forest near Lake Zeribar.

- westernWestern Iran. Vegetatio, **68:** 55-63.
- Fan, Majie. David L. Dettman, Chunhui Song, Xiaomin Fang, Carmala N. Garzione.2007. Climatic variation in the Linxia basin, NE Tibetan Plateau, from 13.1 to 4.3 Ma: The stable isotope record. Palaeogeography, Palaeoclimatology, Palaeoecology, **247**: 313–328.
- Farrand, W.R. 1979: Blank on the Pleistocene map. Geographical Magazine, **5:** 48-54.
- Griffiths I. Huw, Schwalb, Antji, Stevens R. Lora. 2001. Environmental change in southwestern Iran: tThe Holocene ostracoda fauna of Lake Mirabad. The Holocene, 11: 757-764.
- Hammarlund. Dan, Svante Bjorck, Bjorn Buchardt, Carsten Israelson, Charlotte T. Thomsen. 2003. Rapid hydrological changes during the Holocene revealed by stable isotope records of lacustrine carbonates from Lake Igelsjon, southern Sweden. Quaternary Science Reviews, 22: 353-370.
- Hutchinson, G. F. and Cowgill, U.M. 1963: Chemical examination of a core from Lake Zeribar. Iran. Science140: 67-69.
- Jones D. Matthew, Robert C. Neil . 2007. Interpreting lake isotope record of Holocene environmental change in the Eastern Mediterranean. Quaternary international, **181**: 32-38.
- Jones, M. Palaeoclimatic research within the Mamasani Archaeological Project. unpublished data.
- Kehl, M., Frechen, M., Skowronek, A., 2005. Palaeosol derived from loess and loess-like sediments in the Basin of Perspolis, southern Iran. Quaternary International, **45**: 135-149.
- Kehl, M., Sarvati, R., Ahmadi, H., Frechen, M., Skowronek, A., 2005. Loess- Paleosol sequences along a climatic gradient in Northern Iran. Eiszeitalter und Gegenwart, **55**: 149-173.

- Kelts, K. and Shahrabi, M. 1986. Holocene sedimentology of hypersaline Lake UrmiaUremia. northwestern Iran. Palaeogeography, Palaeoclimatology, Palaeoecology. **54:** 105-30.
- Kim, S., O' Neil, J.R., 1997. Equilibrium and nonequilibrium oxygen isotope effects in synthetic carbonates. Geochimica et Cosmochimica Acta, 61: 3461–3475
- Lahijani. H, V Tavakoli and M. Hosseindoost. 2007. History of Caspian Environmental Changes by Stable Isotope Records. *J. of Coastal Research*. **50:** 438-442. (In Persian)
- Leng. J. Melanie, and Jim D. Marshall. 2004. Palaeoclimate interpretation of stable isotope data from lake sediment archives. Quaternary Science Reviews, 23:811-831.
- Mark Buhay William, Shawna Simpson, Harvey Thorleifson, Mike Lewis, John King, Alice Telka, Paul Wilkinson, Jeff Babb, Sandra Timsic And Dan Bailey. 2009. A 1000-year record of dry conditions in the eastern Canadian prairies reconstructed fromoxygenfrom oxygen and carbon isotope measurements on Lake Winnipeg sediment organics. *J. of quaternary science*, **24**: 426–436.

(In Persian)

- Megard. R.O. 1967. Late-Quaternary Cladocerat of Lake Zeribar, western Iran. Ecology, **48:**179-89.
- Ramezani, E. Mohammad R. Marvie M., Hans-Dieter K., Ahmadi H.and Joosten, H. 2008. The late-Holocene vegetation history of the Central Caspian (Hyrcanian) forests of northern Iran. The Holocene, **18:** 307–321. (In Persian)
- Roberts. N, J. M. Reed, M.J. Leng, C. Kuzucuoglu, M. Fontugne J. Bertaux, H. Woldring, S. Bottemaj S. Black, E. Hunt' and M. Karabiyiko'lu. 2001. The tempo of Holocene climatic change in the eastern Mediterranean region: new high-

- resolution crater-lake sediment data from central Turkey. The Holocene, 11: 721-736.
- Rozanski K. Rozanski, L. Araguas, R. Gonfiantini. 1992. Relation between long-term trends of oxygen -18 isotope composition of precipitation and climate, Science, **258**: 981-985.
- Schwilb. Antje, Stephen J. Burns, Kerry Kelts 1999. Holocene environments from stable isotope stratigraphy of ostracodsand authigenic carbonate in Chilean Altiplano Lakes. Palaeogeography, Palaeoclimatology, Palaeoecology, **148**: 153–168.
- Scshilman Bettina, Miryam Bar-Matthews, Ahuva Almongi-Labin, Boaz Luz. 2001 Global climate instability reflected by Eastern Mediterranean marine records during the late Holocene. Palaeogeography, Palaeoclimatology, Palaeoecology. **176:** pp.157-176.
- Shahrabi, M. 1994. Geology of Iran (Seas and lakes of Iran) Geology organization of Iran publication. The Holocene, **12**: 850-859.
- Snyder, J. A., Wasylik, K., Fritz, S.C. and Wright, H.E. Jr, 2001. Diatom-based conductivity reconstruction and palaeoclimatic interpretation of a 40-ka record from Lake Zeribar, Iran. The Holocene, 11: 737-745.
- Stevens R. Lora, Ito Emi, Schwalb Antji, Wright Jr Herbert. 2006. Timing of atmospheric precipitation in Zagros Mountain inferred from a multi-proxy record from lake Mirabad, Iran. Quaternary research, **66:** 494-500.
- Stevens, L.R., Wright, H.E. Jr and Ito, E. 2001. Proposed changes inseasonalityin seasonality of climate during the LateglacialLate glacial and Holocene at Lake Zeribar, Iran. The Holocene, 11: 747-755.
- Tanner, H. Lawrence. 2010. Chapter 4 Continental Carbonates as Indicators of Paleoclimate development in sedimentology, **62:**179-214.

- Van Zeist, W. and Bottema, S. 1977: Palyinological investigations in western IranIran. Palaeohistoria, **19:** 19-95.
- Van Zeist, W. and Wright, H. E. 1963. Preliminary pollen studies at Lake Zeribar, Zagros Mountains, and southwestern Iran. Science, **140**: 65-67.
- Wang R.L.; Scarpitta S.C.; Zhang S.C.; Zheng M. P. 2002. Later Pleistocene/Holocene climate conditions of Qinghai-Xizhang Plateau (Tibet) based on carbon and oxygen stable isotopes of Zabuye Lake sediments, Earth and Planetary Science Letters, Volume, 203: 461-477.
- Wasylikowa. K. 1967: Late Quternary Quaternary plant macrofossils

- from Lake Zeribar, western Iran. Review of Palaeobotany and Palinology, **2:** 13-18.
- Wich Lucia. Genry Lemcke and Michael Sturm 2003. Evidence of Lateglacial and Holocene climatic change and human impact in eastern Anatolia: high-resolution pollen, charcoal, isotopic and geochemical records from the laminated sediments of Lake Van, Turkey. The Holocene, **13:** 665-675.
- Xu. Hai, Li Ai, Liangcheng Tan, Zhisheng An. 2006. Stable isotopes in bulk carbonates and organic matter in recent sediments of Lake Qinghai and their climatic implications, *J. of Chemical Geology*, **235**: 262–275.